

THE 21ST INTERNATIONAL OPERATIONS & MAINTENANCE CONFERENCE IN THE ARAB COUNTRIES

A Real Time Evacuation Model for Commercial Buildings in KSA

Eng. Nouf Trad Alanazi - Zutari

¶⊗@© #OmaintecConf

An Initiative by

OMAINTEC المجلس العربي للتشغيل والصيانة



Oraanized by

NIEC Interna المجلس العريبي



Introduction

Visionary Leadership: Crown Prince Mohammed bin Salman's vision for a prosperous and diversified Saudi Arabia.

Economic Diversification: The 2030 Vision focuses on reducing dependence on oil and fostering a dynamic and diversified economy.

Infrastructure Development: population growth due to up scaling current and new cities with Mega projects, such as metro lines and theme parks, are pivotal for the nation's growth.

Impact on Residents: These developments are more than physical changes; they are enhancing the quality of life for all Saudi residents.

Mega projects: must have a detailed emergency evacuation plan.

لۇلىق VISION 230

المملكة العربية السعودية KINGDOM OF SAUDI ARABIA





When there is a fire, every second

counts.



2019 A huge fire at the <u>Haramain</u> railway station in <u>#Jeddah</u>



2022 A huge fire at the Dhahran mall in #Dhahran



Literature Review



nome #OmaintecConf

According to Saudi Civil Defense In the year 2019:

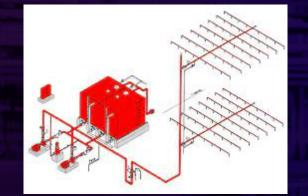
49,577,167 material losses 1809 injuries 149 deaths.

A well-designed fire evacuation plan is important to avoid the unnecessary loss of human life and property.

Building information modeling (BIM) can keep fire emergency evacuation plans up-to-date. using BIM, inspections and rescues would be more effective, improve quality, and reduce time, all of which would save lives.



Firefighting system

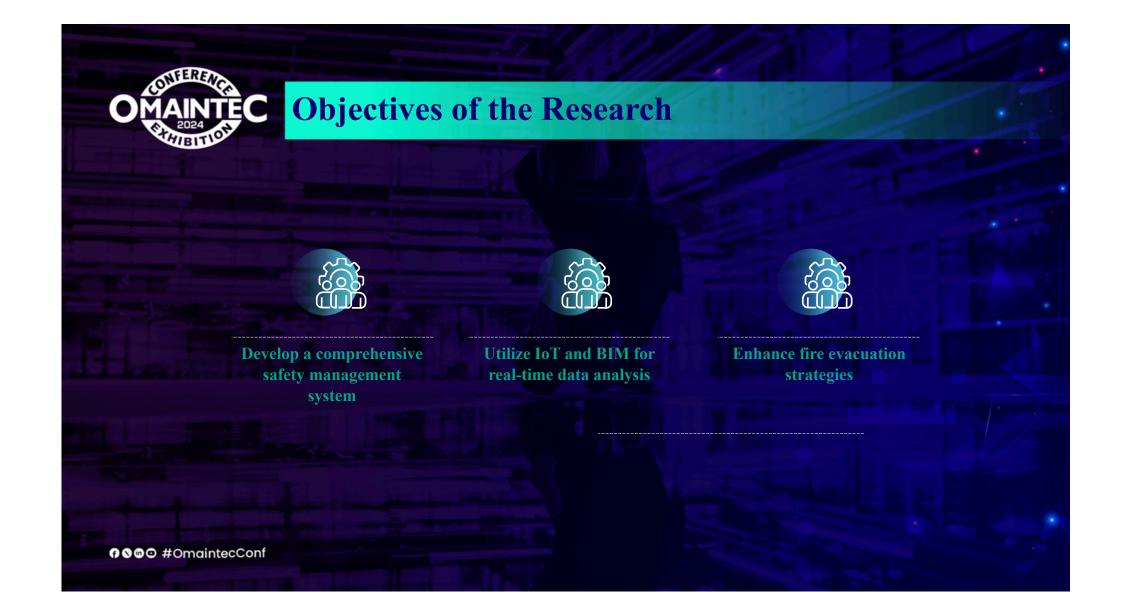


Traditional Firefighting system

DEVELOPMENT WIRELESS NETWORK



New Trends in Firefighting system





Proposed BIM-Based Framework

The research methodology in four stages:

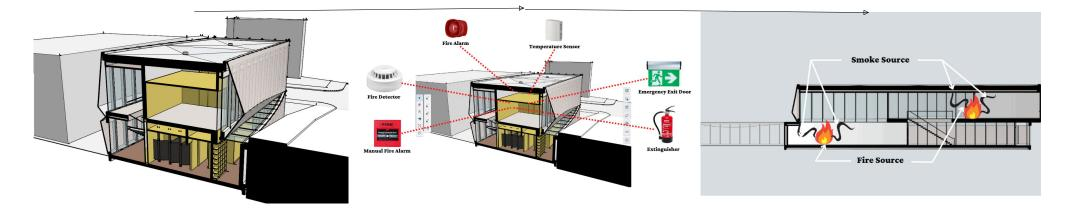
- 1. Building a 3D model using Revit® software.
- 2. Implementing a smart fire detection system.
- 3. Data processing and analysis.
- 4. Fire and smoke simulation using FDS, SimSchale, and Pathfinder.

Level 5 Firefighter Safety Engineer Maintenance Technician System integration Fire Simulation Smoke Simulation Fire Dynamic Simulator (FDS) SimScale Webina Level 4 Evacuation Simulation plan Pathfinder evacuation simulation Fire Controlling compermentation Evacuation Data Storage Fire alert Equipment control Light control Level 3 control control Detectors Sensors (IP Level 2 IP address track Smoke Flame Heat fire alarm syste Firefighting equipment location Building information P Level 1 Building Building Fire Emergency evacuation AUTODESK REVIT Extinguishers Alarms naterials detectors equipment

Users



Proposed prototype - Office Building



- Display the results of fire scenarios simulated in the office building.
- Emphasize the system's ability to predict fire locations and severity.
- Discuss how evacuation paths are determined in real-time based on simulation data.



Using BIM for Evacuation Management

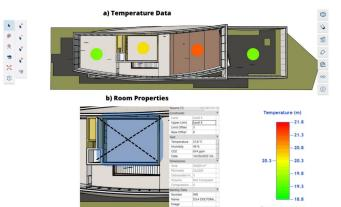


illustration of temperature values in the BIM model



illustration of the proposed system

Dynamo provides visual programming code for BIM that can be used to visualize sensor data in real-time.

nome #OmaintecConf



Conclusion



nome #OmaintecConf

This study proposes a fire evacuation management system using sensors to:

detect a fire early by understanding the fire and smoke behaviors

collect and analyze environmental and temperatures data collected by sensors.

determination of the location of its occupant suggest ideal methods of evacuation <u>Dynamic compartmentation.</u>

the study showed that BIM tools can:

visualize environmental data in a 3D model. track the residents in real-time. alert residents.



THE 21ST INTERNATIONAL **OPERATIONS & MAINTENANCE** CONFERENCE IN THE ARAB COUNTRIES

THANK YOU!

A S D D #OmaintecConf

An Initiative by



لمحلس العربب للتشغيل والصيانا

EXICON. International Group مجمـوعة أكزيكون الدولية

Organized by